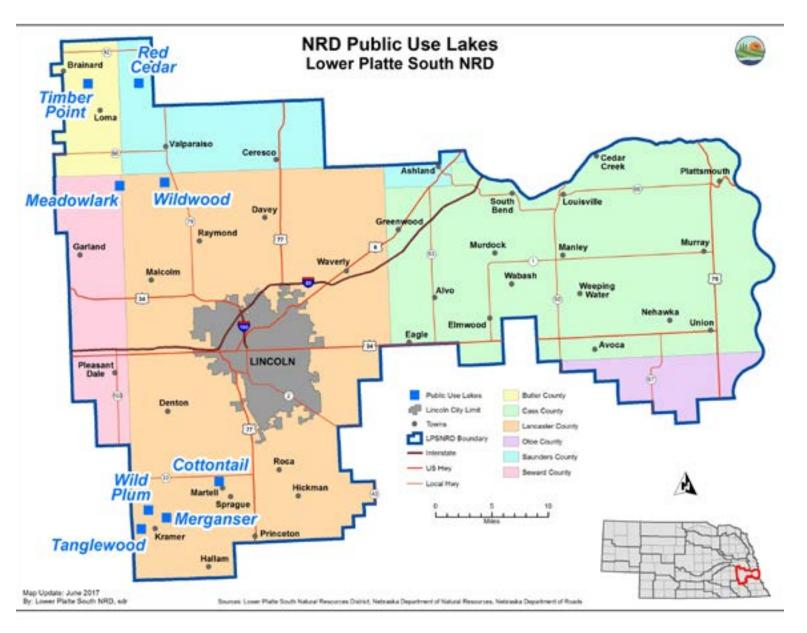
# FLOOD CONTROL & RECREATION

The NRD lakes are great places for almost any favorite outdoor activity; fishing, hunting, camping, hiking, birding, or just relaxing. The NRD maintains about 180 flood control dams throughout the District. Eight of the largest flood control dams have also been developed for public recreation. No permits are required for entry, but Nebraska hunting and fishing licenses are required for those activities. Any special regulations are posted at each entrance.



For more information see www.lpsnrd.org > Recreation.





## **ABOUT THE NRD**

The Lower Platte South Natural Resources District is one of 23 districts in the state of Nebraska. Formed in 1972 for the purpose of managing the state's natural resources, with an emphasis on watershed management. Programs and activities include all areas of natural resource management and development: tree planting, flood protection, wildlife habitat, stream bank stabilization, environmental education, land treatment, water monitoring and many others. The districts are partially funded by property taxes and governed by a board of directors—elected representatives who serve four-year terms. The NRD system is local government working to protect local natural resources. The Lower Platte South NRD includes nearly all of Lancaster and Cass counties and parts of Seward, Saunders, Otoe, and Butler counties.







LOWER PLATTE SOUTH natural resources district

Lower Platte South NRD • 3125 Portia Street PO Box 83581 • Lincoln, Nebraska 68501-3581 Phone: (402) 476-2729 • Fax: (402) 476-6454

The Lower Platte South NRD is an Equal Opportunity Provider and Employer

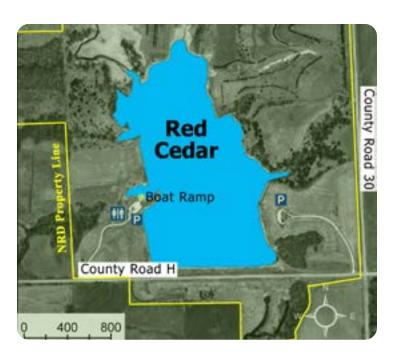


www.lpsnrd.org



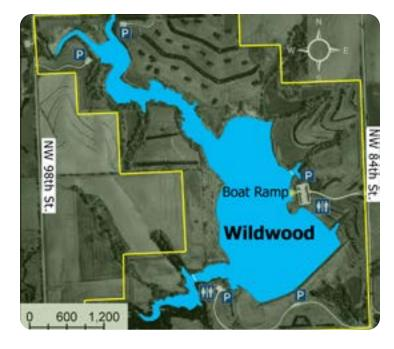
#### **MEADOWLARK**

- Location: Four miles west, one north and one west of Agnew
- Total acres: 320
- Lake Acres: 55
- Renovated: 2007
- Fish: bluegill, largemouth bass, and channel catfish.
- Boating enhancement, including new ramp on west shore, 2007



#### **RED CEDAR**

- Location: Six miles north and two miles west of **Valparaiso**
- Total acres: 175
- Fish: bluegill, largemouth bass,
- channel catfish, flathead catfish, crappie and carp.
- 2017: New boat ramp installed



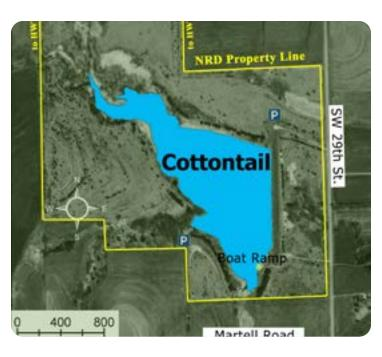
#### WILDWOOD

- Location: Two miles north of Branched Oak Lake
- Total acres: 491
- Lake Acres: 103
- Renovated: 2002
- Fish: bluegill, sunfish, largemouth bass, channel catfish, walleye and crappie.



#### **TIMBER POINT**

- Location: One mile east, one south and one east of Brainard
- Total acres: 160
- Lake Acres: 29
- Renovated: 2005
- bluegill, largemouth bass, channel catfish, and muskellunge.
- Boating enhancement, including new ramp, 2006.

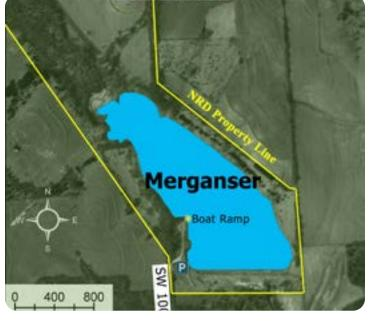


Wild

Plum

#### COTTONTAIL

- Location: One mile north Fish: bluegill, of Martell
- Total acres: 148
- Lake Acres: 29
- Renovated: 2007
- largemouth bass, and channel catfish.
- Boating enhancement, including new ramp, 2007.



#### **MERGANSER**

- Location: One mile north and one mile east of Kramer
- Total acres: 103
- Lake Acres: 41
- Renovated: 2005
- Fish: bluegill, largemouth bass, and channel catfish.



#### WILD PLUM

- Location: 1.5 miles north and 0.5 west of Kramer • Included in current
- Total acres: 35
- Lake Acres: 16
- Fish: bluegill, largemouth bass, and
- channel catfish.
- Aquatic Habitat Plan. Project anticipated in next few years.



### **TANGLEWOOD**

- Location: one mile west Fish: mostly bullhead, of Kramer
- Total acres: 68
- Lake Acres: 33
- due to widely fluctuating water levels.